# C O N S E R V A T I O N N E W S

MERCER COUNTY SOIL CONSERVATION DISTRICT 1400 Hwy 49 N #102, Beulah, ND 58523 www.mercercountyscd.org

## 2019 ACHIEVEMENT WINNER ROBERT & MARLENE SCHRIEFER



Robert & Marlene Schriefer have been ranching in Western Mercer County since 1936. The Schriefer's feel conservation has been vital to the success and sustainability of their operation.

They have installed numerous conservation practices throughout the years including several miles of cross-fencing, pipelines and water systems, field and farmstead windbreaks, grass seeding and ponds. They are proud of their efforts to keep cover on the ground to maintain and improve soil health.

Living and working on a multi-generational operation gives them the opportunity to continually be learning and trying new practices to improve productivity and the health of the landscape. They attribute the success of the operation in part to the conservation practices that have been adopted and installed over the years. These efforts have built a solid foundation for the 4th and 5th generations who now call the ranch home.



Mercer County Soil Conservation District 2019 Board of Supervisors

> Gerald Bauman Chairman Golden Valley

Marc Schriefer, Vice-Chairman Golden Valley

> Janet Connolly Golden Valley

Jeff Ellwein Pick City

Wayne Windhorst Stanton


**SCD Staff** Sarah Tunge, District Manager

Brian Kerns, Watershed Coordinator/District Tech

Mark Johannes, District Tech/ Watershed

NRCS Staff Lori Klein, District Conservationist

> Pedro Cruz-Carballo, Soil Conservationist





# Bakken Development and Working Lands Program (BDWLP)

## FOR:

### LANDOWNERS in oil-producing counties

- Assistance with:
  - Developing prescribed grazing strategies.
  - Recommendations for cover crops well-suited for grazing and soil quality rehabilitation.
  - Reclamation of oil and infrastructure sites.
  - Establishing vegetation and habitat around energy development sites.
- Cost-share on:
  - Grass seeding, which may include payment during the establishment phase.
  - Installation of range infrastructure.
  - Implementation of restoration activities.
- Local contacts to implement:
  - NRCS / Soil Conservation District offices
  - Partners for Fish & Wildlife offices
  - Game & Fish Private Lands Biologists

# EXAMPLE OF GRAZING PROJECT:

Existing Well
Water Tank
Vater Tank
Project Area
Cross Fence
Water Pipeline

- 60/40 Cost-share on fencing & water.
- Assistance with cover crop planning and grass seeding for soil quality rehabilitation.
- Payment while grass seeding gets established.
- Creation of map for infrastructure installation.
- Cultural review assistance.



# ENERGY SITE PROJECTS

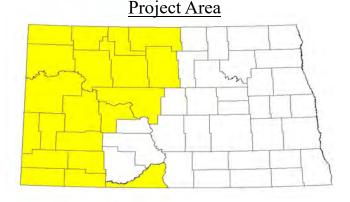


- Cost-share for vegetative cover establishment adjacent to or "square-off" well pads/energy sites.
- Reclamation of oil and infrastructure sites with assistance from the Department of Mineral Resources.
- Connecting landowners with energy industry contacts for better communication on the impacts of development.

#### NORTH DAKOTA NATURAL RESOURCES TRUST

### MERCER COUNTY SOIL CONSERVATION DISTRICT

1400 Hwy 49 N, Beulah 701-873-2101 ext 3. mcscd@westriv.com



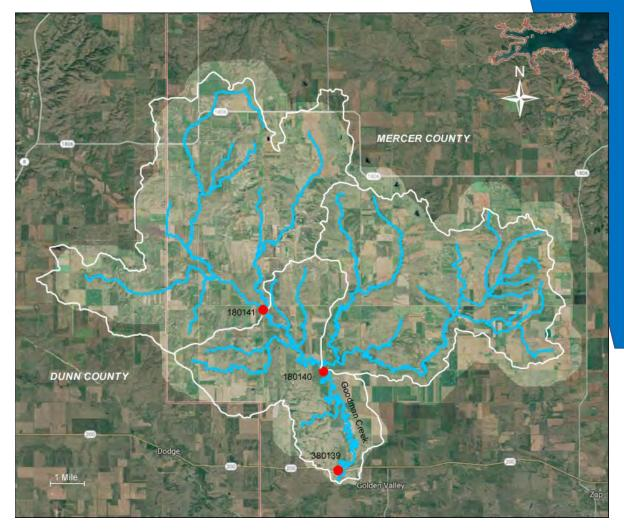
Mercer County Soil Conservation District







# **GOODMAN CREEK WATERSHED**



The Mercer County Soil Conservation District is reopening the Goodman Creek watershed for 2 years. The project is active from **now until October 2021**. Any land within the project area is eligible for cost share. The cost share is **60/40%** on agriculture operation improvements, but these improvements must have some conservation benefits.

Improvements that the watershed can cost share include:

Manure Management Systems		Fencing	Pipelines	Waterways
Wells	Tanks	Cover Crops	Grass Plantings	Tree Planting

Repaid costs are based on receipts after the improvements have been installed.

Contact us with your farm/ranch improvement ideas to start your watershed project.

mark.johannes@nd.nacdnet.net brian.kerns@nd.nacdnet.net 701-873-2101 ext 3

1400 Hwy 49N #102, Beulah, ND 58523

Mercer County Soil Conservation District